Eastlink Ambient
Air Quality Monitoring
Report No: DAT4782





NATA Accreditation No:

14184

Transfield Services Limited

Eastlink Ambient Air Quality

Monitoring System Report

1st July 2010 – 30th September 2010

Report issue date: 27th October 2010

Maintenance contract: MC621

This document is issued in accordance with NATA's accreditation requirements.

Accredited for compliance with ISO/IEC 17025







Transfield Services Limited

Customer Details		
Customer	Transfield Services Ltd	
Contact name	Alex Monson	
Address	Transfield Services	
	PO Box 804	
	Ringwood	
	VIC	
	3134	
Email	amonson@connecteast.com.au	
Phone	03 9755 1716	

Report	Revision	Date	Analyst
DAT4782	0	27/10/10	AK

Report by

Ashlea King (name)

(signature)

NATA Signatory/Signatory:

(name)

(signature)

NATA Signatory Andres Quijano ERS Manager





Transfield Services Limited

CONTENTS

Customer Details2
Revision History2
1.0 Executive Summary4
2.0 Introduction
3.0 Monitoring and Data Collection5
3.1 Station Parameters6
3.2 Data Collection Methods7
3.2.1 Data Acquisition8
3.3 Data Validation and Reporting9
3.3.1 Validation9
3.3.2 Reporting9
4.0 Air Quality Goals10
5.0 Calibrations and Maintenance10
5.1 Units and Uncertainties10
5.2 Maintenance
6.0 Results15
6.1 Percentage Availability15
6.2 Graphical Reports18
7.0 Valid Data Exception Tables24
8.0 Discussion
Appendix 135
Appendix 236



Eastlink Ambient AQM DAT4782



Transfield Services Limited

1.0 Executive Summary

EastLink is a motorway, which runs between Donvale in Melbourne's north east, to Frankston in the south-east of Melbourne. Transfield services are responsible for the operation and maintenance of the 39 kilometre road and have commissioned Ecotech P/L to monitor the ambient air quality outside the two Eastlink tunnels and provide maintenance and reporting services. CO, NO_x and particulate data are monitored, along with meteorological data. Monitoring of these parameters allows any changes in the ambient air quality to be quickly identified and recorded.

The three ambient Eastlink sites are located around the north east end of the Eastlink freeway at Chaim Crt, Craig Rd and Heads Rd. Ecotech P/L commenced monitoring of these sites on June 16th 2010.

The overall percentage availability at Chaim Crt and Craig Rd was above 95% for the reporting period. At Heads Rd, the overall percentage availability fell below this threshold at 93%.

No readings over the State Environmental Planning Policy (SEPP) intervention levels were recorded during the reporting period.



Transfield Services Limited



2.0 Introduction

Ecotech P/L was commissioned by Transfield Services to provide monitoring and data reporting for the Eastlink ambient air quality monitoring network, located as detailed in Table 1. Ecotech commenced data collection from the Eastlink network on the 16th June 2010.

This report presents the data for the period July to September 2010.

The data presented in this report:

- Describes air quality measurements
- Compares monitoring results
- Has been quality assured
- Complies with NATA accreditation requirements, where applicable

3.0 Monitoring and Data Collection

The Eastlink monitoring network consists of three ambient air quality monitoring stations. Station locations and parameters monitored are described below.

Table 1: Eastlink monitoring network sites geographical co-ordinates

Site Name	Geographical Coordinates
Chaim Crt	37°48′30.55″S, 145°12′36.59″E
Craig Rd	37°48′7.85″S, 145°12′24.14″E
Heads Rd	37°48′7.39″S, 145°11′43.50″E

A siting audit conducted on 17 June 2010 showed that the siting of the Chaim Crt and Craig Rd sites complies with AS/NZS 3580.1.1:2007 Methods for sampling and analysis of ambient air. The Heads Rd site does not comply with the above standard as the monitoring equipment is situated too close to trees.

These sites are classified as neighbourhood stations according to AS/NZS 3580.1.1:2007 Methods for sampling and analysis of ambient air.



WORLD CLASS environmental MONITORING

Transfield Services Limited

3.1 Station Parameters

The Eastlink monitoring stations are equipped to measure the following parameters:

Table 2: Parameters measured at the Eastlink ambient monitoring sites

Station	Parameter Measured	Instrument	
	NO, NO ₂ , NO _x	Ecotech EC9841	
	СО	Ecotech EC9830	
	PM_{10}	Rupprecht & Patashnick TEOM	
	PM _{2.5}	Rupprecht & Patashnick TEOM FDMS	
Chaim Crt	Wind Speed	Vaisala WS425	
	Wind Direction	Vaisala WS425	
	Ambient Temperature	Vaisala HMP45A	
	Relative Humidity	Vaisala HMP45A	
	Solar Radiation	Middleton Solar Pyranometer SK-01-D2	
	NO, NO ₂ , NO _x	Ecotech EC9841	
	СО	Ecotech EC9830	
	PM_{10}	Rupprecht & Patashnick TEOM	
Craig Rd	Wind Speed	Vaisala WS425	
-	Wind Direction	Vaisala WS425	
	Ambient Temperature	Vaisala HMP45A	
	Relative Humidity	Vaisala HMP45A	
	NO, NO ₂ , NO _x	Ecotech EC9841	
	СО	Ecotech EC9830	
	PM_{10}	Rupprecht & Patashnick TEOM	
Heads Rd	Wind Speed	Vaisala WS425	
	Wind Direction	Vaisala WS425	
	Ambient Temperature	Vaisala HMP45A	
	Relative Humidity	Vaisala HMP45A	





Transfield Services Limited

3.2 Data Collection Methods

The following methods are used for data collection:

Table 3: Methods

Parameter Measured	Method	Description
NO, NO ₂ , NO _x	AS 3580.5.1-1993	Methods for sampling and analysis of ambient air. Method 5.1: Determination of oxides of nitrogen - Chemiluminescence method
со	AS 3580.7.1-1993	Methods for sampling and analysis of ambient air. Method 7.1: Determination of carbon monoxide — Direct-reading instrumental method
PM ₁₀ (TEOM)	AS 3580.9.8-2008	Methods for sampling and analysis of ambient air. Method 9.8: Determination of suspended particulate matter - PM ₁₀ continuous direct mass method using a tapered element oscillating microbalance analyser.
PM _{2.5} (TEOM FDMS)	In-house method 7.3	In-house Method 7.3: Determination of suspended particulate matter – PM ₁₀ and PM _{2.5} continuous direct mass method using a tapered element oscillating microbalance analyser.
Wind Speed	AS 2923-1987	Ambient Air – Guide for measurement of horizontal wind for air quality applications
Wind Direction	AS 2923-1987	Ambient Air – Guide for measurement of horizontal wind for air quality applications





Transfield Services Limited

Table 3: Methods (continued)

Parameter Measured	Method	Description
Sigma	AS 2923-1987	Ambient Air – Guide for measurement of horizontal wind for air quality applications
Ambient Temperature	US EPA 454/R-99-005	Meterological Monitoring Guidance for Regulatory Modeling Applications
Relative Humidity	US EPA 454/R-99-005	Meterological Monitoring Guidance for Regulatory Modeling Applications
Solar Radiation	US EPA 454/R-99-005	Meterological Monitoring Guidance for Regulatory Modeling Applications

3.2.1 Data Acquisition

Data acquisition is done using a PC based WinAQMS logger (using WinCollect® Version 4.0 & WinAQMS® Version 2.0) situated at each of the three monitoring sites; Chaim Crt, Craig Rd and Heads Rd. Each logger is equipped with a 3G modem for remote data collection. The recorded data is remotely collected from the AQMS loggers on a daily basis and stored at Ecotech's Environmental Reporting Services (ERS) department in Melbourne. Data samples are logged in 5 minute intervals.



ECOTECH

WORLD CLASS
environmental

Transfield Services Limited

3.3 Data Validation and Reporting

3.3.1 Validation

The Ecotech ERS department perform daily data checks to ensure maximum data capture rates are maintained. Any equipment failures are communicated to the responsible field engineers for urgent rectification. Ecotech ERS maintains two distinct databases containing non-validated and validated data respectively.

The validated database is created by duplicating the non-validated database and then flagging data affected by instrument faults, calibrations and other maintenance activities. The data validation software requires the analyst to supply a valid reason (e.g. backed by maintenance notes, calibration sheets etc) in the database for flagging any data as invalid.

Validation is performed by the operator, and the validation is reviewed. All data is checked and graphs and reports are generated based on the verified 5 minute data.

3.3.2 Reporting

The reported data is in 3 Microsoft Excel format files named "Chaim Crt Data Report Jul_Sep10.xls", "Craig Rd Data Report Jul_Sep10" and "Heads Rd Data Report Jul Sep10".

Each Excel file consists of 4 Excel spreadsheets:

- 1. Cover
- 2. 1 Hour Data
- 3. 24 Hour Data
- 4. Valid Data Exception Table

The data contained in these reports is based on Australian Eastern Standard Time. Data is for all parameters measured continuously. All averages are calculated from the 5 minute data.

Averaging times are reported for the end of the period, i.e. the hourly average 02:00am is for the data collected from 1:00am to 2:00am.

Transfield Services Limited



4.0 Air Quality Goals

The air quality goal requirements for particulates at the Eastlink monitoring network sites are shown below.

Table 4: SEPP Schedule B Intervention Levels

Parameter	Time Period	Intervention Level	Units
NO ₂	1 hour	140	ppb
СО	1 hour	29	ppm
PM ₁₀	24 hour	60	μg/m³
PM _{2.5}	24 hour	36	μg/m³

5.0 Calibrations and Maintenance

5.1 Units and Uncertainties

The uncertainties for each parameter have been determined by the manufacturers tolerance limits of the equipment's parameters, and by the applicable Australian Standard.

Table 5: Units and Uncertainties

Parameter	Units	Resolution	Uncertainty	Range
NO	ppb	1 ppb	± 14 ppb K factor of 2.01	0 ppb to 500 ppb
NO ₂	ppb	1 ppb	± 16 ppb K factor of 2.01	0 ppb to 500 ppb
NO _x	ppb	1 ppb	± 14 ppb K factor of 2.01	0 ppb to 500 ppb
со	ppm	0.1 ppm	± 1.1 ppm K factor of 2	0 ppm to 50 ppm



Table 5: Units and Uncertainties (continued)

Parameter	Units	Resolution	Uncertainty	Range
PM ₁₀ (TEOM)	μg/m³	0.1 μg/m³	$\pm 5.0 \mu g/m^3 \text{or} 3.6\% \text{of}$ reading, whichever is the greater K factor of 1.96	0 μg/m³ to several g/m³
PM _{2.5} (TEOM FDMS)	μg/m³	0.1 μg/m³	±5.0 μg/m³ or 3.6% of reading, whichever is the greater K factor of 1.96	0 μg/m³ to several g/m³
Vector Wind Speed	m/s	0.1 m/s	±0.22 m/s or 3.0% of reading, whichever is greater K factor of 1.96	0 m/s to 15 m/s
Vector Wind Direction	Deg (°)	1°	±4.0° K factor 2.11	0° to 360°
Solar Radiation	W/m²	1 W/m²	± 5 % of reading or ±32 w/m² or whichever is greater K factor of 1.96	0 to 1100 W/m²
Ambient Temperature	°C	0.1°C	± 0.25°C K factor of 2.01	0°C to 50°C
Relative Humidity	%	1%	± 5% K factor of 2.31	0-100%

The reported uncertainties are expanded uncertainties calculated using coverage factors which give a level of confidence of approximately 95%.



Transfield Services Limited



5.2 Maintenance

The last calibrations for the following parameters have been performed on the indicated date. Data supplied after this time is subject to verification to be performed at the next calibration cycle.

Tables 6, 7 and 8 indicate when the particulate, gas and meteorological equipment were last calibrated

Table 6: Chaim Court Maintenance Table July to September 2010

Parameter	Scheduled Maintenance Performed	Date Scheduled Maintenance performed	Last Calibration Date
NO, NO ₂ , NO _x	Yes	22/09/10	22/09/10
СО	Yes	22/09/10	22/09/10
PM_{10}	Yes	21/07/10	21/07/10
PM _{2.5}	Yes	16/07/10	16/07/10
Wind Speed*	Yes	23/09/10	23/09/10
Wind Direction*	Yes	23/09/10	23/09/10
Ambient Temperature	Yes	12/07/10	12/07/10
Relative Humidity	Yes	12/07/10	12/07/10
Solar Radiation**	No	N/A	ТВА

^{*}Instrument covered by Ecotech's NATA scope of accreditation from the calibration date onwards

^{**}Provision of this service not covered by NATA scope of accreditation.

Table 7: Craig Rd Maintenance Table July to September 2010

Parameter	Scheduled Maintenance Performed	Date Scheduled Maintenance performed	Last Calibration Date
NO, NO ₂ , NO _x	Yes	22/09/10	22/09/10
СО	Yes	22/09/10	22/09/10
PM ₁₀	Yes	12/07/10	12/07/10
Wind Speed*	Yes	24/09/10	24/09/10
Wind Direction*	Yes	24/09/10	24/09/10
Ambient Temperature	Yes	12/07/10	12/07/10
Relative Humidity	Yes	12/07/10	12/07/10

^{*}Instrument covered by Ecotech's NATA scope of accreditation from the calibration date onwards

Table 8: Heads Rd Maintenance Table July to September 2010

	Scheduled	Date Scheduled	
Parameter	Maintenance	Maintenance	Last Calibration Date
	Performed	performed	
NO, NO ₂ , NO _x	Yes	22/09/10	22/09/10
СО	Yes	22/09/10	22/09/10
PM ₁₀	Yes	20/07/10	20/07/10
Wind Speed*	Yes	27/09/10	27/09/10
Wind Direction*	Yes	27/09/10	27/09/10
Ambient Temperature	Yes	20/07/10	20/07/10
Relative Humidity	Yes	21/07/10	21/07/10

^{*}Instrument covered by Ecotech's NATA scope of accreditation from the calibration date onwards



Transfield Services Limited



6.0 Results

6.1 Percentage Availability

Percentage availability is based on 1 hour averages, calculated from 5 minute data, and refers to the amount of available data collected for July to September 2010.

The percentage of available data is calculated using the following equation:

Availability = (Reported air quality data / Total data) x 100%

- Reported air quality data = Number of instrument readings which have been verified through a NATA or quality assured process as appropriate and excludes all data errors, zero data collection due to calibration, failures and planned and unplanned maintenance.
- Total data = Total number of instrument readings since the start of the term assuming no maintenance, errors, loss of data or calibration.

WORLD CLASS environmental MONITORING

Table 9: Monthly Percentage Availability for Eastlink Sites for July to September 2010

Parameter	Chaim Crt	Craig Rd	Heads Rd
r ai ailletei	%	%	%
NO, NO ₂ , NO _x	91	95	87
СО	95	96	92
PM ₁₀	99	99	97
PM _{2.5}	100	N/A	N/A
WS, WD, Sigma	100	99	98
AT	100	100	98
RH	100	100	98
SR	100	N/A	N/A

^{*} Bold values indicate Overall Percentage Availability below 95%

WORLD CLASS, environmental MONITORING

Table 10: Exceedences Above SEPP Intervention Levels for July to September 2010

Station	Parameter	Time Period	Value of Exceedence	Date of Exceedence
	NO ₂	1 hour	•	-
	со	1 hour	-	-
Chaim Crt	PM ₁₀	24 hour	-	-
	PM _{2.5}	24 hour	-	-
	NO ₂	1 hour	-	-
Craig Rd	со	1 hour	-	-
	PM ₁₀	24 hour	-	-
	NO ₂	1 hour	-	-
Heads Rd	со	1 hour	-	-
	PM ₁₀	24 hour	-	-



Transfield Services Limited

6.2 Graphical Reports

Validated 5 minute data for NO, NO₂, NO_x, CO, PM₁₀, PM_{2.5}, wind speed and wind direction were used to construct the following monthly graphical representations.

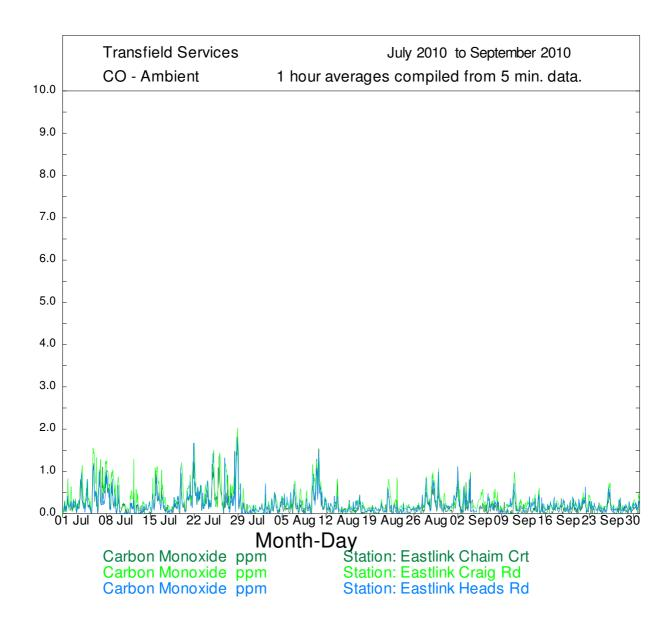


Figure 1: CO 1-hour Averages for July to September 2010



DAT4782



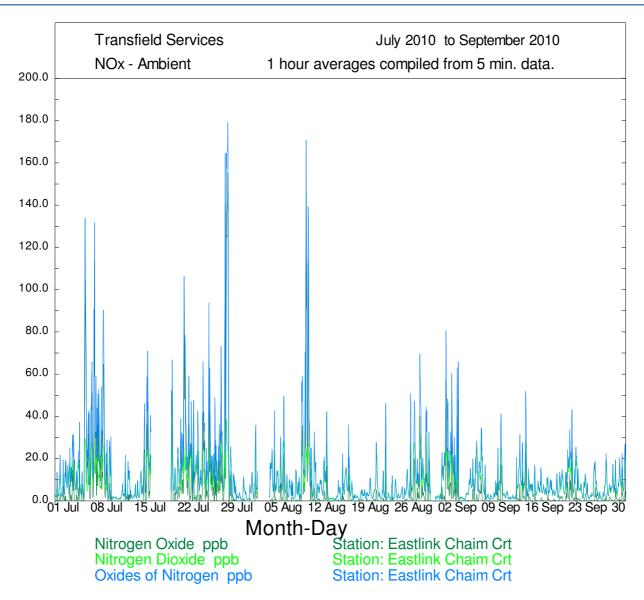


Figure 2: Chaim Crt NO, NO₂, NO_x 1-hour Averages for July to September 2010



DAT4782



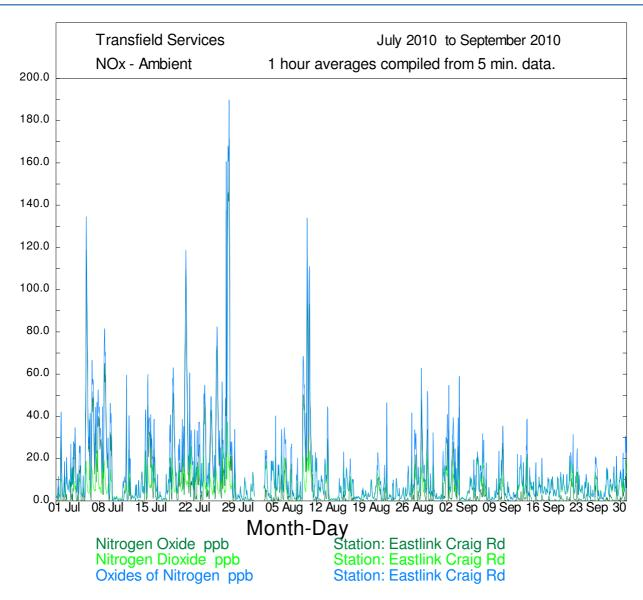


Figure 3: Craig Rd NO, NO₂, NO_x 1-hour Averages for July to September 2010



WORLD CLASS, environmental MONITORING

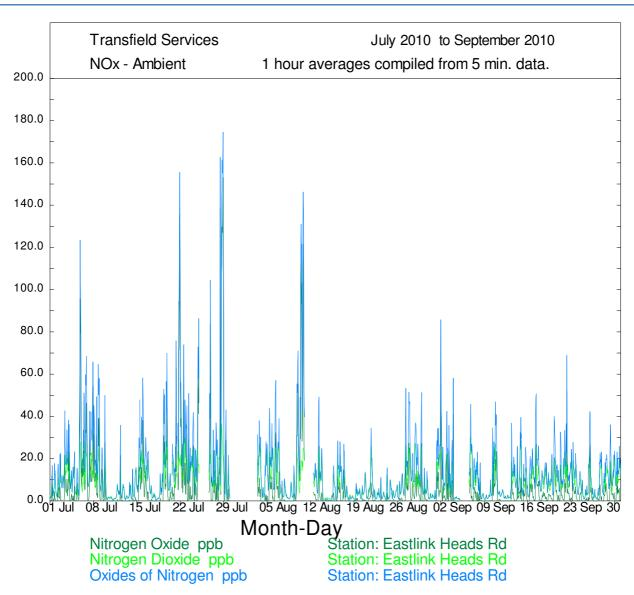


Figure 4: Heads Rd NO, NO₂, NO_x 1-hour Averages for July to September 2010



WORLD CLASS environmental

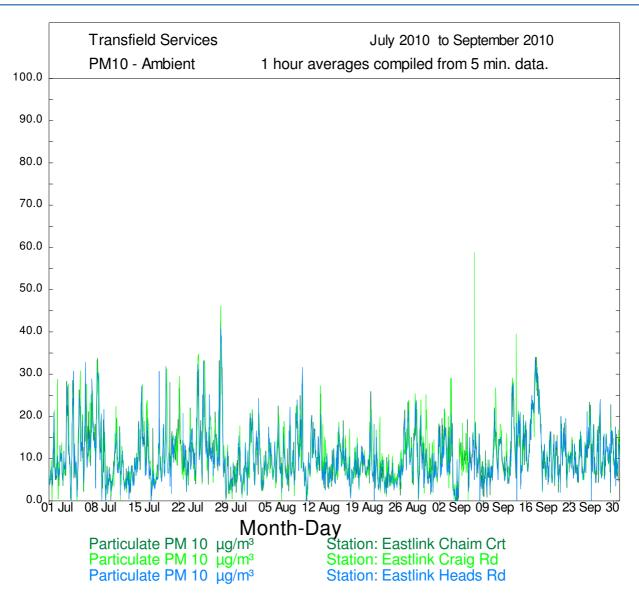


Figure 5: PM₁₀ 1-hour Averages for July to September 2010



WORLD CLASS environmental MONITORING

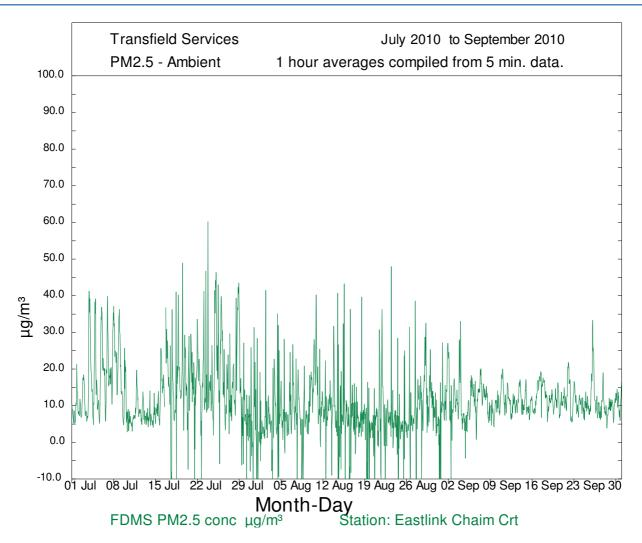


Figure 6: PM_{2.5} 1-hour Averages for July to September 2010





Transfield Services Limited

7.0 Valid Data Exception Tables

Table 11: Chaim Crt Valid Data Exception Table

Start Date	End Date	Reason	Change Details	User Name	Change Date
2/07/10 12:45	31/07/10 23:50	Intermittent zero reference checks	СО	AK	2/08/2010
2/07/10 12:50	2/07/10 12:50	Maintenance - wind sensor check	WS, WD, Sigma	AK	2/08/2010
6/07/10 11:15	6/07/10 11:15	Data transmission error	NO, NO ₂ , NO _x	AK	2/08/2010
14/07/10 17:10	14/07/10 17:10	Data affected by environmental conditions - wind speed spike	WS, WD, Sigma	AK	2/08/2010
16/07/10 11:25	16/07/10 15:20	Scheduled maintenance - yearly	NO, NO ₂ , NO _x	AK	2/08/2010
16/07/10 11:25	16/07/10 16:30	Scheduled maintenance - yearly	СО	AK	2/08/2010
16/07/10 12:30	16/07/10 16:55	Scheduled maintenance - yearly	PM10	AK	2/08/2010
16/07/10 12:30	16/07/10 17:05	Scheduled maintenance - yearly	PM2.5	AK	2/08/2010
16/07/10 15:25	16/07/10 22:10	Overnight span out of tolerance	NO, NO ₂ , NO _x	AK	2/08/2010
16/07/10 22:15	19/07/10 12:20	Instrument fault	NO, NO ₂ , NO _x	AK	2/08/2010
19/07/10 12:25	19/07/10 12:50	Maintenance - replaced sintered filter	СО	AK	2/08/2010
19/07/10 12:25	19/07/10 15:45	Maintenance - repaired NOx instrument fault	NO, NO ₂ , NO _x	AK	2/08/2010
19/07/10 15:05	19/07/10 15:45	Maintenance - span check	СО	AK	2/08/2010
19/07/10 15:00	20/07/10 09:40	Scheduled maintenance —yearly (TEOM zero check)	PM ₁₀	AK	2/08/2010
20/07/10 09:45	20/07/10 10:00	Maintenance – TEOM zero filter removed	NO, NO ₂ , NO _x	AK	2/08/2010





Table 11: Chaim Crt Valid Data Exception Table (continued)

Start Date	End Date	Reason	Change Details	User Name	Change Date
20/07/10 10:10	20/07/10 10:35	Maintenance - function check	NO, NO ₂ , NO _x	AK	2/08/2010
20/07/10 10:40	20/07/10 11:15	Scheduled maintenance - yearly	AT	AK	2/08/2010
28/07/10 17:20	28/07/10 17:20	Data affected by environmental conditions - wind speed spike	WS, WD, Sigma	АК	2/08/2010
30/07/10 09:05	30/07/10 09:05	Data affected by environmental conditions - wind speed spike	WS, WD, Sigma	AK	2/08/2010
2/08/10 16:15	2/08/10 16:20	Maintenance - RS232 cable replaced	All channels	AK	6/09/2010
2/08/10 16:25	2/08/10 16:50	Stabilisation after maintenance	PM ₁₀	AK	6/09/2010
2/08/10 16:25	2/08/10 17:00	Stabilisation after maintenance	PM _{2.5}	AK	6/09/2010
2/08/10 16:25	4/08/10 09:55	Maintenance - NOx analyser removed for service	NO, NO ₂ , NO _x	АК	6/09/2010
4/08/10 10:00	4/08/10 10:55	Maintenance - NOx analyser replaced	NO, NO ₂ , NO _x	AK	6/09/2010
6/08/10 13:45	30/08/10 20:10	Intermittent additional automatic calibration checks	со	AK	6/09/2010
13/08/10 10:45	13/08/10 10:50	Data affected by environmental conditions - wind speed spike	WS, WD, Sigma	AK	6/09/2010
20/08/10 07:45	20/08/10 07:45	Data affected by environmental conditions - wind speed spike	WS, WD, Sigma	AK	6/09/2010
24/08/10 10:15	24/08/10 10:55	Scheduled maintenance - monthly	NO, NO ₂ , NO _x	AK	6/09/2010





Table 11: Chaim Crt Valid Data Exception Table (continued)

Start Date	End Date	Reason	Change Details	User Name	Change Date
24/08/10 10:15	24/08/10 12:30	Scheduled maintenance - monthly	СО	AK	6/09/2010
24/08/10 10:45	24/08/10 10:50	Scheduled maintenance - monthly	PM ₁₀	AK	6/09/2010
24/08/10 10:45	24/08/10 11:10	Scheduled maintenance - monthly	PM _{2.5}	AK	6/09/2010
29/08/10 09:30	29/08/10 09:40	Data affected by environmental conditions - wind speed spike	WS, WD, Sigma	AK	6/09/2010
30/08/10 13:55	30/08/10 15:10	Maintenance - NOx analyser swapped out	NO, NO ₂ , NO _x	AK	6/09/2010
31/08/10 08:45	31/08/10 08:45	Data transmission error	NO, NO ₂ , NO _x	АК	6/09/2010
2/09/10 13:45	2/09/10 13:50	Maintenance - TEOM filter change and instrument stabilisation	PM ₁₀	AK	5/10/2010
2/09/10 13:45	2/09/10 13:45	Stabilisation after maintenance	PM _{2.5}	AK	5/10/2010
2/09/10 12:00	30/09/10 23:50	Intermittent additional automatic calibration checks	СО	АК	5/10/2010
4/09/10 14:25	4/09/10 14:30	Data affected by environmental conditions - wind speed spike	WS, WD, Sigma	АК	5/10/2010
5/09/10 01:50	5/09/10 02:00	Stabilisation after power interruption	PM _{2.5} , PM ₁₀	АК	5/10/2010
5/09/10 02:05	5/09/10 02:15	Power interruption	All channels	АК	5/10/2010
5/09/10 02:20	5/09/10 02:30	Stabilisation after power interruption	CO, NO, NO ₂ , NO _x	AK	5/10/2010
5/09/10 02:20	5/09/10 02:50	Stabilisation after power interruption	PM ₁₀	AK	5/10/2010

WORLD CLASS, environmental MONITORING

Table 11: Chaim Crt Valid Data Exception Table (continued)

Start Date	End Date	Reason	Change Details	User Name	Change Date
5/09/10 02:20	5/09/10 03:00	Stabilisation after power interruption	PM _{2.5}	AK	5/10/2010
17/09/10 12:10	17/09/10 12:15	Power interruption	All channels	AK	5/10/2010
17/09/10 12:20	17/09/10 12:20	Stabilisation after power interruption	со	AK	5/10/2010
17/09/10 12:20	17/09/10 12:50	Stabilisation after power interruption	PM ₁₀	AK	5/10/2010
17/09/10 12:20	17/09/10 12:55	Stabilisation after power interruption	PM _{2.5}	AK	5/10/2010
22/09/10 10:20	22/09/10 10:40	Scheduled maintenance - monthly	CO, NO, NO ₂ , NO _x	AK	5/10/2010
23/09/10 10:25	23/09/10 15:50	Maintenance - wind sensor calibration	WS, WD, Sigma	AK	5/10/2010



Eastlink Ambient AQM

Report No: DAT4782



Table 12: Craig Rd Valid Data Exception

Start Date	End Date	Reason	Change Details	User Name	Change Date
1/07/10 09:10	21/07/10 15:50	Data affected intermittently by environmental conditions - wind speed spike	WS, WD, Sigma	AK	2/08/2010
12/07/10 12:15	12/07/10 15:50	Scheduled maintenance - yearly	СО	AK	2/08/2010
12/07/10 12:15	12/07/10 16:10	Scheduled maintenance - yearly	NO, NO ₂ , NO _x	AK	2/08/2010
12/07/10 12:25	12/07/10 15:20	Scheduled maintenance - yearly	PM ₁₀	AK	2/08/2010
12/07/10 14:35	12/07/10 16:00	Scheduled maintenance - yearly	AT, RH	AK	2/08/2010
14/07/10 13:55	14/07/10 14:10	Scheduled maintenance - yearly	NO, NO ₂ , NO _x	AK	2/08/2010
15/07/10 11:55	15/07/10 15:40	Scheduled maintenance - yearly	NO, NO ₂ , NO _x	AK	2/08/2010
15/07/10 12:05	15/07/10 13:00	Scheduled maintenance - yearly	СО	AK	2/08/2010
15/07/10 14:40	15/07/10 15:40	Scheduled maintenance - yearly	NO, NO ₂ , NO _x	AK	2/08/2010
15/07/10 22:45	15/07/10 23:45	Additional intermittent zero checks	СО	АК	2/08/2010
2/08/10 01:50	3/08/10 11:05	Overnight span out of tolerance	NO, NO ₂ , NO _x	АК	6/09/2010
2/08/10 16:15	2/08/10 16:15	Power interruption	All channels	AK	6/09/2010
2/08/10 16:20	2/08/10 16:25	Instrument stabilisation following power failure	СО	AK	6/09/2010
2/08/10 16:20	2/08/10 16:50	Instrument stabilisation following power failure	PM ₁₀	AK	6/09/2010





Table 12: Craig Rd Valid Data Exception Table (continued)

Start Date	End Date	Reason	Change Details	User Name	Change Date
2/08/10 01:50	3/08/10 11:05	Overnight span out of tolerance	NO, NO ₂ , NO _x	AK	6/09/2010
3/08/10 11:10	3/08/10 11:55	Maintenance - remote calibration	CO, NO, NO ₂ , NO _x	AK	6/09/2010
12/08/10 09:55	12/08/10 10:04	Maintenance - remote calibration	CO, NO, NO ₂ , NO _x	АК	6/09/2010
12/08/10 10:15	12/08/10 10:20	Data affected by environmental conditions - wind speed spike	WS, WD, Sigma	AK	6/09/2010
16/08/10 07:05	16/08/10 07:10	Data affected by environmental conditions - wind speed spike	WS, WD, Sigma	АК	6/09/2010
19/08/10 08:50	19/08/10 08:50	Data affected by environmental conditions - wind speed spike	WS, WD, Sigma	AK	6/09/2010
23/08/10 06:30	23/08/10 06:30	Data affected by environmental conditions - wind speed spike	WS, WD, Sigma	АК	6/09/2010
24/08/10 12:50	24/08/10 13:35	Scheduled maintenance - monthly	CO, NO, NO ₂ , NO _x	АК	6/09/2010
24/08/10 13:20	24/08/10 13:25	Scheduled maintenance - monthly	PM ₁₀	АК	6/09/2010
27/08/10 06:45	27/08/10 06:45	Data affected by environmental conditions - wind speed spike	WS, WD, Sigma	AK	6/09/2010
4/09/2010 6:30	27/09/2010 7:50	Data affected intermittently by environmental conditions - wind speed spike	WS, WD, Sigma	AK	6/10/2010
5/09/10 01:50	5/09/10 02:15	Power interruption	All channels	АК	6/10/2010



Table 12: Craig Rd Valid Data Exception Table (continued)

Start Date	End Date	Reason	Change Details	User Name	Change Date
5/09/10 02:20	5/09/10 02:40	Instrument stabilisation following power failure	CO, NO, NO ₂ , NO _x	AK	6/10/2010
5/09/10 02:20	5/09/10 02:50	Instrument stabilisation following power failure	PM ₁₀	AK	6/10/2010
6/09/10 13:00	7/09/10 13:40	Maintenance - TEOM filter change and zero check	PM ₁₀	AK	6/10/2010
10/09/10 13:35	10/09/10 13:55	Maintenance - remote calibration	CO, NO, NO ₂ , NO _x	AK	6/10/2010
17/09/10 12:10	17/09/10 12:15	Power interruption	All channels	AK	6/10/2010
17/09/10 12:20	17/09/10 12:20	Instrument stabilisation following power failure	со	AK	6/10/2010
17/09/10 12:20	17/09/10 12:50	Instrument stabilisation following power failure	PM ₁₀	AK	6/10/2010
22/09/10 09:30	22/09/10 10:05	Scheduled maintenance - monthly	CO, NO, NO ₂ , NO _x	AK	6/10/2010
24/09/10 09:45	24/09/10 16:20	Maintenance - wind sensor calibration	WS, WD, Sigma	AK	6/10/2010



Table 13: Heads Rd Valid Data Exception Table

Start Date	End Date	Reason	Change Details	User Name	Change Date
1/07/10 09:10	31/07/10 11:15	Data affected intermittently by environmental conditions - wind speed spike	WS, WD, Sigma	AK	2/08/2010
15/07/10 09:20	15/07/10 10:55	Scheduled maintenance - yearly	CO, NO, NO ₂ , NO _x	AK	2/08/2010
20/07/10 12:40	20/07/10 16:20	Scheduled maintenance - yearly	СО	AK	2/08/2010
20/07/10 13:25	20/07/10 16:20	Scheduled maintenance - yearly	NO, NO ₂ , NO _x	AK	2/08/2010
20/07/10 14:30	20/07/10 17:40	Scheduled maintenance - yearly	PM ₁₀	AK	2/08/2010
20/07/10 13:55	20/07/10 14:25	Scheduled maintenance - yearly	AT, RH	AK	2/08/2010
20/07/10 23:30	21/07/10 09:50	Intermittent additional zero checks	СО	AK	2/08/2010
21/07/10 10:20	21/07/10 14:10	Scheduled maintenance - yearly	CO, NO, NO ₂ , NO _x	AK	2/08/2010
21/07/10 10:30	22/07/10 14:00	Scheduled maintenance - yearly (TEOM zero check)	PM ₁₀	AK	2/08/2010
25/07/10 01:50	26/07/10 14:35	Overnight span out of tolerance	CO, NO, NO ₂ , NO _x	AK	2/08/2010
26/07/10 14:40	26/07/10 14:40	Maintenance - remote calibration	CO, NO, NO ₂ , NO _x	AK	2/08/2010
30/07/10 01:50	1/08/10 00:00	Overnight span out of tolerance	NO, NO ₂ , NO _x	AK	2/08/2010
1/08/10 00:00	1/09/10 00:00	Data affected intermittently by environmental conditions - wind speed spike	WS, WD, Sigma	AK	6/09/2010
1/08/10 00:00	3/08/10 09:25	Overnight span out of tolerance	NO, NO ₂ , NO _x	AK	6/09/2010



Table 13: Heads Rd Valid Data Exception Table (continued)

Start Date	End Date	Reason	Change Details	User Name	Change Date
3/08/10 09:30	3/08/10 10:15	Maintenance - remote calibration	CO, NO, NO ₂ , NO _x	AK	6/09/2010
4/08/10 11:20	4/08/10 13:25	Maintenance - NOx analyser swapped out for service	NO, NO ₂ , NO _x	AK	6/09/2010
4/08/10 12:20	4/08/10 13:10	Maintenance - NOx analyser swapped out for service	СО	AK	6/09/2010
4/08/10 13:10	4/08/10 13:10	Data transmission error	All channels	AK	6/09/2010
9/08/10 14:15	9/08/10 15:45	Maintenance - NOx analyser swapped back in	CO, NO, NO ₂ , NO _x	AK	6/09/2010
11/08/10 01:50	12/08/10 09:50	Overnight span out of tolerance	NO, NO ₂ , NO _x	AK	6/09/2010
12/08/10 09:55	12/08/10 10:40	Maintenance - remote calibration	CO, NO, NO ₂ , NO _x	AK	6/09/2010
24/08/10 14:00	24/08/10 14:50	Scheduled maintenance - monthly	CO, NO, NO ₂ , NO _x	AK	6/09/2010
5/09/10 02:05	6/09/10 01:35	Power interruption	All channels	AK	5/10/2010
6/09/10 01:55	6/09/10 16:45	Additional intermittent automatic calibration checks	СО	AK	5/10/2010
11/09/10 07:15	11/09/10 07:15	Data affected by environmental conditions - wind speed spike	WS, WD, Sigma	AK	5/10/2010
12/09/10 06:10	12/09/10 06:15	Data affected by environmental conditions - wind speed spike	WS, WD, Sigma	AK	5/10/2010
18/09/10 08:20	18/09/10 10:40	Additional intermittent automatic calibration checks	СО	AK	5/10/2010
21/09/10 06:45	21/09/10 06:45	Data affected by environmental conditions - wind speed spike	WS, WD, Sigma	AK	5/10/2010



WORLD CLASS, environmental MONITORING

Table 13: Heads Rd Valid Data Exception Table (continued)

Start Date	End Date	Reason	Change Details	User Name	Change Date
21/09/10 10:35	21/09/10 10:35	Data affected by environmental conditions - wind speed spike	WS, WD, Sigma	AK	5/10/2010
21/09/10 10:55	21/09/10 11:00	Data affected by environmental conditions - wind speed spike	WS, WD, Sigma	AK	5/10/2010
22/09/10 11:05	22/09/10 11:30	Scheduled maintenance - monthly	CO, NO, NO ₂ , NO _x	AK	5/10/2010
22/09/10 13:05	22/09/10 13:05	Data transmission error	All channels	AK	5/10/2010
27/09/10 10:00	27/09/10 15:50	Maintenance - wind sensor calibration	WS, WD, Sigma	AK	5/10/2010



WORLD CLASS environmental environmental

Transfield Services Limited

8.0 Discussion

- Percentage availability for all parameters at Chaim Crt, except oxides of nitrogen, was above 95% for the reporting period. The percentage availability for oxides of nitrogen was low, at 91%, due to a combination of instrument faults, power interruptions and the overnight spans being out of tolerance occasionally.
 - Percentage availability for all parameters at the Craig Rd station was above 95% for the reporting period.
 - The percentage availability for particulate and meteorological parameters at Heads Rd was above 95% for the reporting period, but oxides of nitrogen and CO fell below the threshold at 87% and 92% respectively. The percentage availability for these parameters was low due to a combination of overnight spans being out of tolerance, power interruptions and additional calibration checks.
 - There were no recorded readings over the SEPP intervention levels for the reporting period.
 - Wind sensor calibrations were performed in September 2010 on the dates specified in tables 6, 7 and 8. The wind sensors are covered by Ecotech's NATA scope of accreditation from the calibration date onwards.

END OF REPORT	
END OF REFORM	







Appendix 1

Definitions

NO: Nitric oxide

NO₂: Nitrogen dioxide

NO_x: Oxides of nitrogen

CO: Carbon monoxide

PM₁₀: Particulate less than 10 microns

 $PM_{2.5}$: Particulate less than 2.5 microns

PM_{2.5}_B: PM_{2.5} base mass (without volatiles)

PM_{2.5}_R: PM_{2.5} with volatiles

WS: Wind Speed

WD: Wind Direction

AT: Ambient Temperature

RH: Relative Humidity

SR: Solar Radiation

ppb: Parts per billion

ppm: Parts per million

μg/m³: micrograms per cubic metre @ standard temperature and pressure (0°C and 101.3

kPa)

m/s: metres per second

deg: degrees (True North)

W/m²: Watts per square metre





Appendix 2

Explanation of Exception Table

Logger update and site integration refers to the initial handover and setup time of the instrument when it is first installed and the channels are stabilizing.

Data transmission error refers to a period of time when the instrument could not transmit data. This may be due to interference, or a problem with the phone line or modem.

Instrument fault refers to a period of time when the instrument was not in the normal operating mode and did not measure a representative value of the existing conditions.

Instrument out of service refers to a lack of data due to an instrument being shut down for repair, maintenance or factory calibration.

Maintenance refers to a period of time when the logger / instrument was switched off due to maintenance.

Power Interruption refers to no power to the station, therefore no data was collected at this time